Traffic noise maps of public parks in

Sutton


May 2018

This document shows traffic noise maps for parks in the borough. The noise maps are taken from <u>http://www.extrium.co.uk/noiseviewer.html</u>. Occasionally, google earth or google map images are included to help the reader identify where the park is located.

Similar documents are available for all London Boroughs. These were created as part of research into the impact of traffic noise in London's parks. They should be read in conjunction with the main report and data analysis which are available at http://www.cprelondon.org.uk/resources/item/2390-noiseinparks.

The key to the traffic noise maps is shown here to the right. Orange denotes noise of 55 decibels (dB). Louder noises are denoted by reds and blues with dark blue showing the loudest. Where the maps appear with no colour and are just grey, this means there is no traffic noise of 55dB or above.

Average noise level (dB)





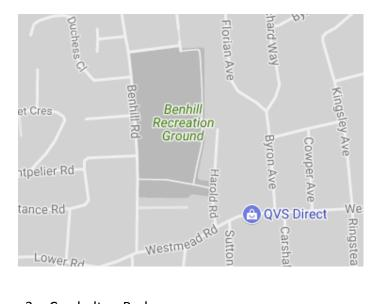
London Borough of Sutton



1. Beddington Park and Grange



2. Benhill Recreation Ground



3. Carshalton Park



- 4. Collingwood Recreation Ground
- 5. Cheam Park



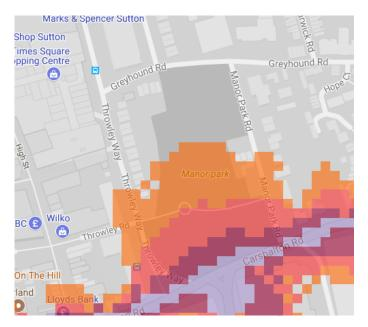
6. The Grove



7. Rosehill Recreation Ground



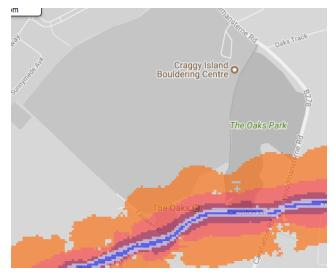
8. Manor Park



9. Nonsuch Park



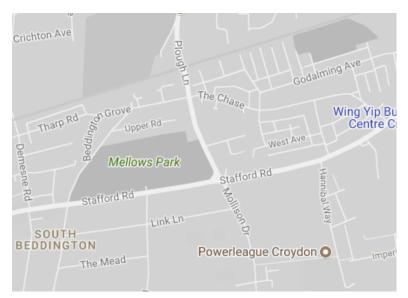
10. The Oaks Park



11. Overton Park Recreation Ground



12. Mellows Park



13. Poulter Park



14. Reigate Avenue Playing Fields



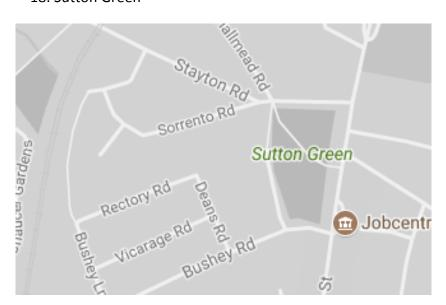
Roundshaw Park
Roundshaw Open Space



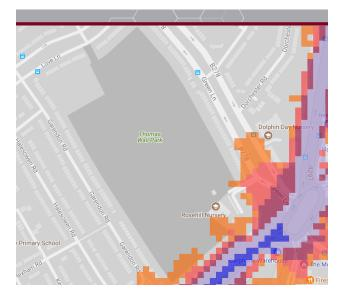
17. St Helier Open Space



18. Sutton Green



19. Thomas Wall Park



20. Hamilton Avenue Rec



21. Sutton Common Rec



22. Mayflower Park Wetlands



23. Dorchester Road Rec



24. Cuddington Rec



25. Fairlands Park



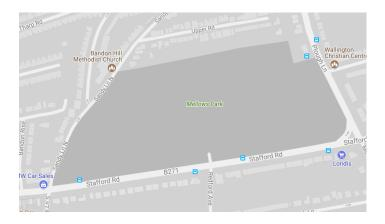
26.Seears Park / Perretts Fields



27.The Wrythe Rec



28 .Mellows Park



29 .Stanley Park





30. Roundshaw Open Space / playing field (half in Croydon)