# Traffic noise maps of public parks in

# Southwark

## May 2018

This document shows traffic noise maps for parks in the borough. The noise maps are taken from <u>http://www.extrium.co.uk/noiseviewer.html</u>. Occasionally, google earth or google map images are included to help the reader identify where the park is located.

Similar documents are available for all London Boroughs. These were created as part of research into the impact of traffic noise in London's parks. They should be read in conjunction with the main report and data analysis which are available at <a href="http://www.cprelondon.org.uk/resources/item/2390-noiseinparks">http://www.cprelondon.org.uk/resources/item/2390-noiseinparks</a>.

The key to the traffic noise maps is shown here to the right. Orange denotes noise of 55 decibels (dB). Louder noises are denoted by reds and blues with dark blue showing the loudest. Where the maps appear with no colour and are just grey, this means there is no traffic noise of 55dB or above.

## Average noise level (dB)





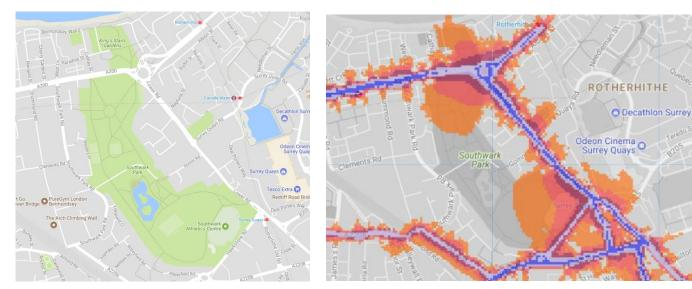
London Borough of Southwark



### 1. Burgess Park



## 2. Southwark Park, King's Stairs Gardens



3. Peckham Rye Park Common



### 4. Dulwich Park

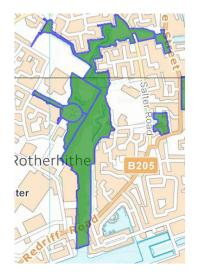


5. Belair Park



6. Russia Dock Woodlands, Stave Hill Ecological Park, Pearsons Park, Dockhill Avenue Park





7. Geraldine Mary Harmsworth Park



8. Brenchley Gardens, One Tree Hill





9. Honour Oak Sports Ground





## 10. Dawson's Hill/Dawson's Heights



11. Sunray Gardens



12. Goose Green



## 13. Nursery Row Park



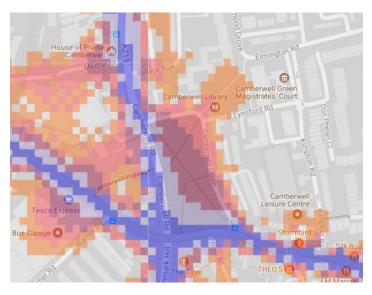
14. Tabard Gardens



15. Lucas Gardens



## 16. Camberwell Green



17. Bermondsey Spa Park



18. Newington Gardens



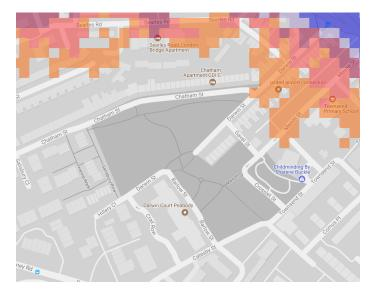
## 19. Gipsy Hill



20. Leathermarket Gardens, Guys Street Park



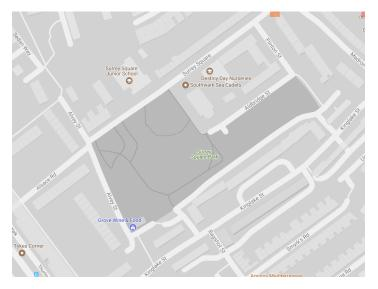
21. Darwin Street



## 22. Pasley Park



## 23. Surrey Square Park



24. Potters Fields Park



### 25. Cossall Park



26. Brunswick Park

