Traffic noise maps of public parks in

Lewisham



May 2018

This document shows traffic noise maps for parks in the borough. The noise maps are taken from http://www.extrium.co.uk/noiseviewer.html. Occasionally, google earth or google map images are included to help the reader identify where the park is located.

Similar documents are available for all London Boroughs. These were created as part of research into the impact of traffic noise in London's parks. They should be read in conjunction with the main report and data analysis which are available at http://www.cprelondon.org.uk/resources/item/2390-noiseinparks.

The key to the traffic noise maps is shown here to the right. Orange denotes noise of 55 decibels (dB). Louder noises are denoted by reds and blues with dark blue showing the loudest. Where the maps appear with no colour and are just grey, this means there is no traffic noise of 55dB or above.

Average noise level (dB) 75.0 and over 70.0 - 74.9 65.0 - 69.9 60.0 - 64.9 55.0 - 59.9



London Borough of Lewisham

1. Pepys Park





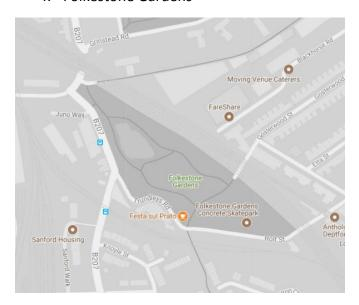
2. Deptford park



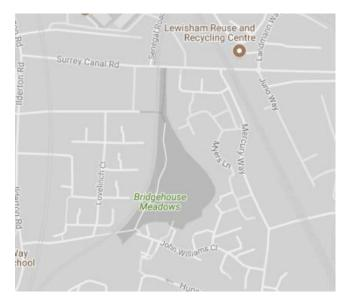
3. Sayes Court Park



4. Folkestone Gardens



5. Bridgehouse Meadows



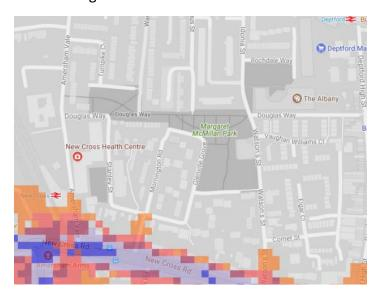
6. Evelyn Green



7. Foredham Park



8. Margaret McMillan Park

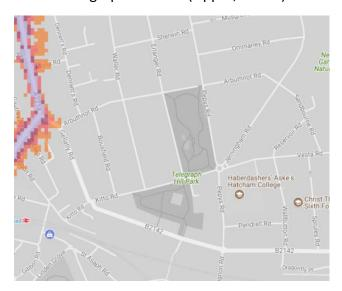


9. Sue Godfrey Local Nature Reserve, St Paul's Church Yard

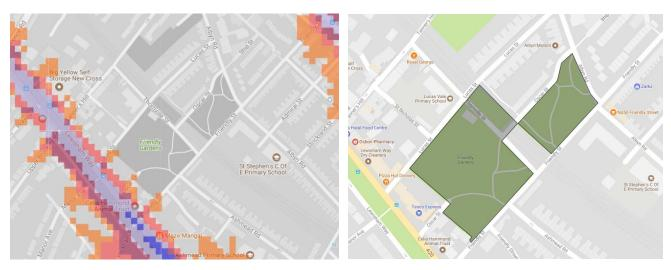




10. Telegraph Hill Park (Upper, Lower)



11. Friendly Gardens



12. Broadway Fields, Brookmill Park



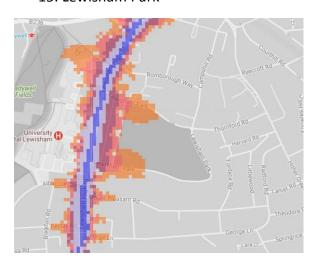
13. Hilly Fields Park



14. Ladywell Fields



15. Lewisham Park



16. Manor Park



17. Manor House Gardens



18. Mountsfield Park



19. Northbrook Park



20. Forster Memorial Park



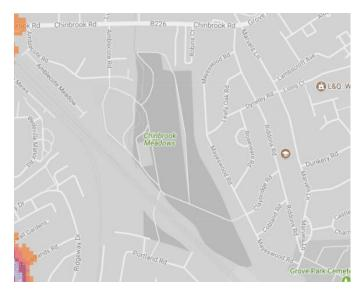
21. Downham Playing Fields, Shaftesbury Park



22. Downham Fields



23. Chinbrook Meadows



24. Beckenham Place Park



25. Southend Park



26. Blythe Hill Fields



27. Mayow Park



28. Home Park



29. Sydenham Wells Park



30. Horniman's Gardens, Horniman's Triangle

