Traffic noise maps of public parks in

Kingston up Thames

May 2018


Campaign to Protect Rural England

This document shows traffic noise maps for parks in the borough. The noise maps are taken from <u>http://www.extrium.co.uk/noiseviewer.html</u>. Occasionally, google earth or google map images are included to help the reader identify where the park is located.

Similar documents are available for all London Boroughs. These were created as part of research into the impact of traffic noise in London's parks. They should be read in conjunction with the main report and data analysis which are available at http://www.cprelondon.org.uk/resources/item/2390-noiseinparks.

The key to the traffic noise maps is shown here to the right. Orange denotes noise of 55 decibels (dB). Louder noises are denoted by reds and blues with dark blue showing the loudest. Where the maps appear with no colour and are just grey, this means there is no traffic noise of 55dB or above.

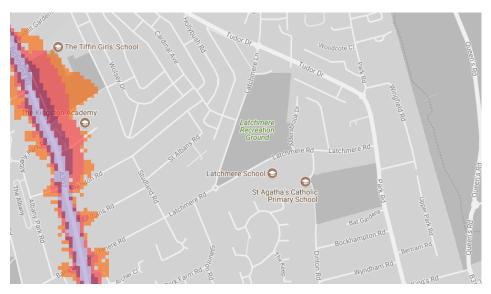
Average noise level (dB)





The Royal Borough of Kingston upon Thames

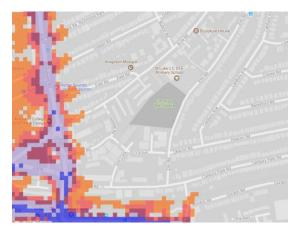
1. Latchmere Recreation Ground



2. Canbury Gardens



3. Elm Road Recreation Ground



4. Fairfield Kingfisher Recreation Ground



5. Athelstan Recreation Ground



6. Kingston Road Recreation Ground



7. Dickerage Recreation Ground



8. Victoria Recreation Ground



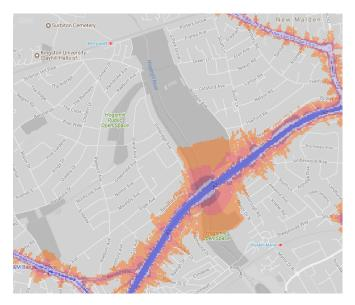
9. Fishponds Open Space



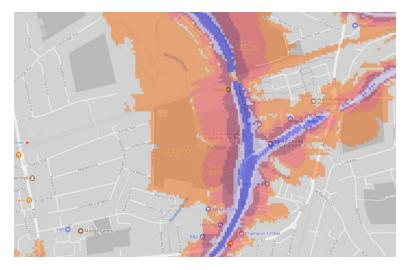
10. Alexandra Park Recreation Ground



11. Hogsmill Open Space



12. Beverley Park



13. Blagdon Road Open Space



14. Manor Park

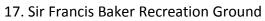


15. King Edwards Recreation Ground



16. RAF Chessington Playground





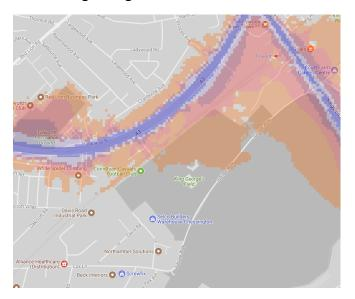




18. Churchfields Recreation Ground



19. King George's Field



20. Motspur Park

