Traffic noise maps of public parks in

Hillingdon



May 2018

This document shows traffic noise maps for parks in the borough. The noise maps are taken from http://www.extrium.co.uk/noiseviewer.html. Occasionally, google earth or google map images are included to help the reader identify where the park is located.

Similar documents are available for all London Boroughs. These were created as part of research into the impact of traffic noise in London's parks. They should be read in conjunction with the main report and data analysis which are available at http://www.cprelondon.org.uk/resources/item/2390-noiseinparks.

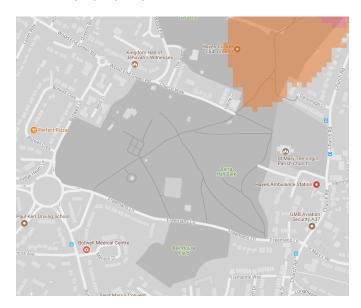
The key to the traffic noise maps is shown here to the right. Orange denotes noise of 55 decibels (dB). Louder noises are denoted by reds and blues with dark blue showing the loudest. Where the maps appear with no colour and are just grey, this means there is no traffic noise of 55dB or above.

Average noise level (dB) 75.0 and over 70.0 - 74.9 65.0 - 69.9 60.0 - 64.9 55.0 - 59.9

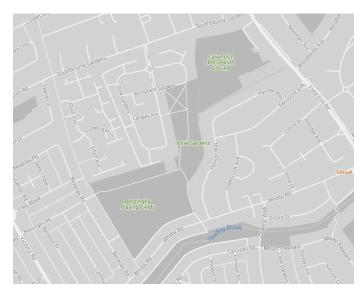


London Borough of Hillingdon

1. Barra Hall Park



2. Bessingby Park, Pine Gardens, Cavendish Recreation Ground



3. Breakspear Crematorium



4. Cowley Recreation Ground





5. Cranford Park, Avenue Park





6. Eastcote House Gardens



7. Elephant Park



8. Hayes End Community Park



9. Hillingdon Court Park



10. Hogs Back Open Space



11. Lake Farm Country Park



12. Minet Country Park





13. Northwood Recreation Ground

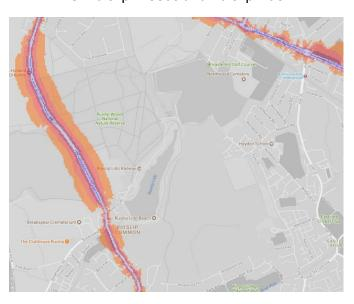


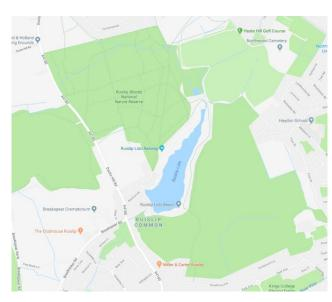
14. Philpot's Farm Open Space





15. Ruislip Woods and Ruislip Lido





16. The Closes Recreation Ground, The Green

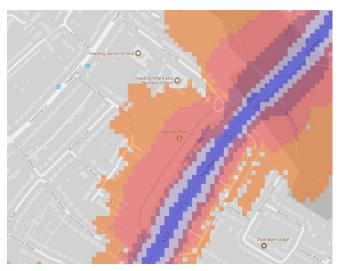




17. Uxbridge Common



18. Warren Park





19. Warrander Park



20. Willow Tree Open Space



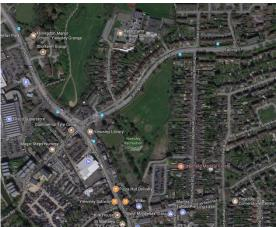
21. Belmore Playing Fields, Grange Park, Yeading Brook Meadows



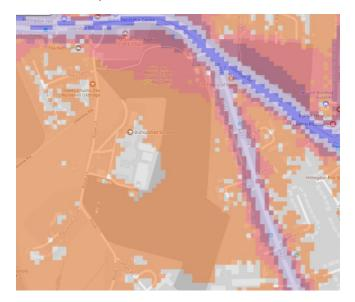


22. Yiewsley Recreation Ground





23. Coney Green



24. The Gravel Pits



25. Field End Road Recreation Ground



26. Roxbourne Park

