Traffic noise maps of public parks in

London Campaign to Protect Rural England

Harrow

May 2018

This document shows traffic noise maps for parks in the borough. The noise maps are taken from http://www.extrium.co.uk/noiseviewer.html. Occasionally, google earth or google map images are included to help the reader identify where the park is located.

Similar documents are available for all London Boroughs. These were created as part of research into the impact of traffic noise in London's parks. They should be read in conjunction with the main report and data analysis which are available at http://www.cprelondon.org.uk/resources/item/2390-noiseinparks.

The key to the traffic noise maps is shown here to the right. Orange denotes noise of 55 decibels (dB). Louder noises are denoted by reds and blues with dark blue showing the loudest. Where the maps appear with no colour and are just grey, this means there is no traffic noise of 55dB or above.

Average noise level (dB) 75.0 and over 70.0 - 74.9 65.0 - 69.9 60.0 - 64.9 55.0 - 59.9

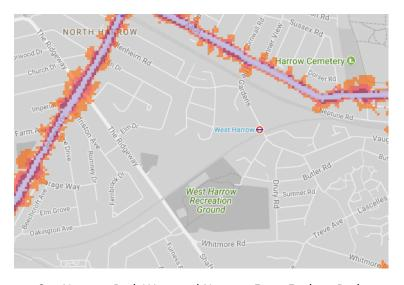


London Borough of Harrow

1. Roxbourne Park



2. West Harrow Recreation Ground



3. Newton Park West and Newton Farm Ecology Park



4. Alexandra Park





5. Roxeth Recreation Ground



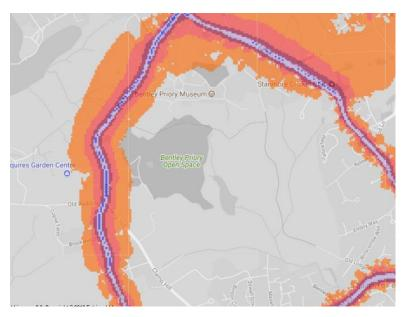
6. Kenton Recreation Ground



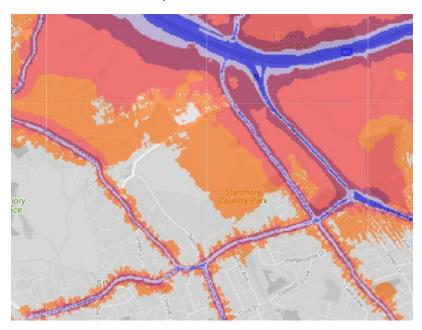
7. Headstone Manor Recreation Ground



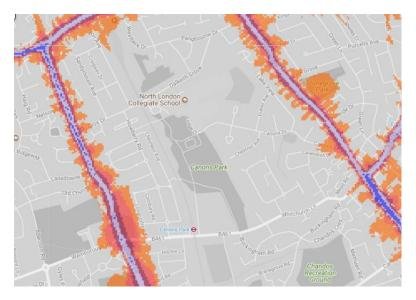
8. Bentley Priory



9. Stanmore Country Park



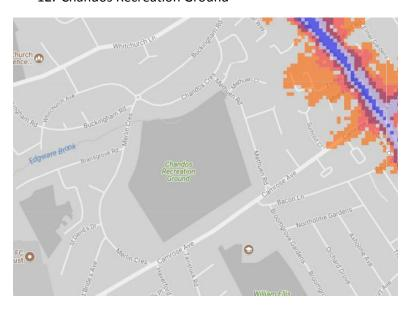
10. Canons Park



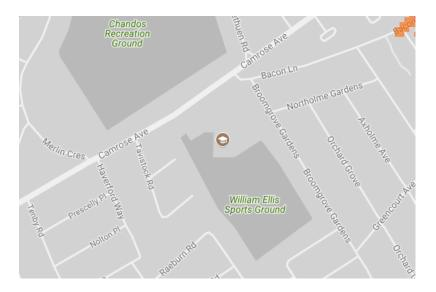
11. ASL Cannons Park Playing Fields



12. Chandos Recreation Ground



13. William Ellis sports ground



14. Queensbury Park



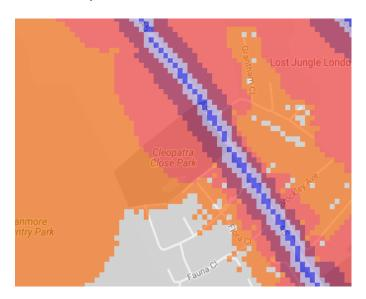
15. Centenary Park



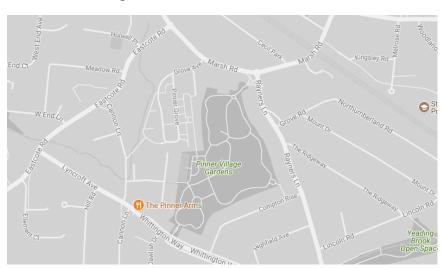
16. Harrow Weald Recreation Ground



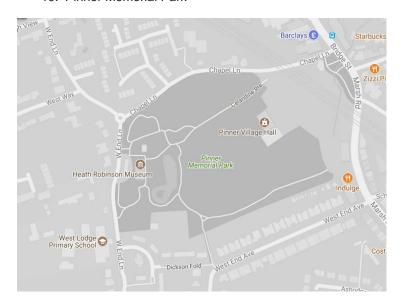
17. Cleopatra Close Park



18. Pinner Village Gardens



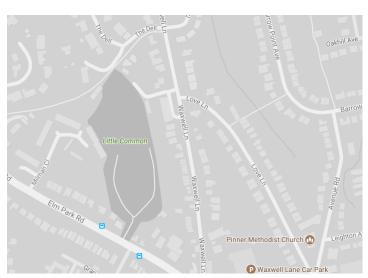
19. Pinner Memorial Park



20. Montesole Playing Fields



21. Little Common

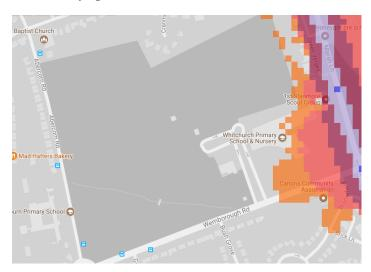


22. Stanmore Marsh

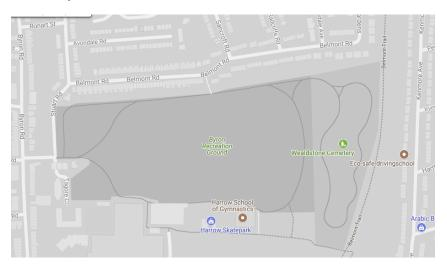




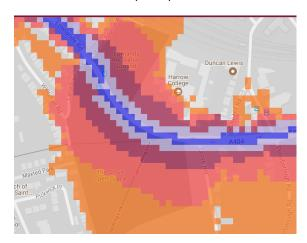
23. Playing Fields East of Marsh Lane



24. Byron Rec



25. The Grove Open Space





26. Churchfields / Sports Fields (South of Whimore Rd)

