Traffic noise maps of public parks in

Bexley

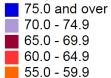
May 2018

This document shows traffic noise maps for parks in the borough. The noise maps are taken from <u>http://www.extrium.co.uk/noiseviewer.html</u>. Occasionally, google earth or google map images are included to help the reader identify where the park is located.

Similar documents are available for all London Boroughs. These were created as part of research into the impact of traffic noise in London's parks. They should be read in conjunction with the main report and data analysis which are available at http://www.cprelondon.org.uk/resources/item/2390-noiseinparks.

The key to the traffic noise maps is shown here to the right. Orange denotes noise of 55 decibels (dB). Louder noises are denoted by reds and blues with dark blue showing the loudest. Where the maps appear with no colour and are just grey, this means there is no traffic noise of 55dB or above.

Average noise level (dB)

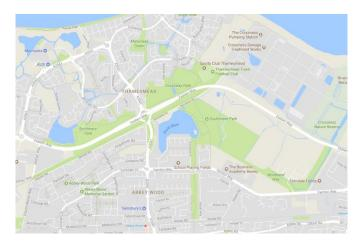




London Borough of Bexley



1. Birchmere Park, Southmere Park, Woodland Way, Crossway Park





2. Frank's Park



3. Northumberland Heath Recreation Ground



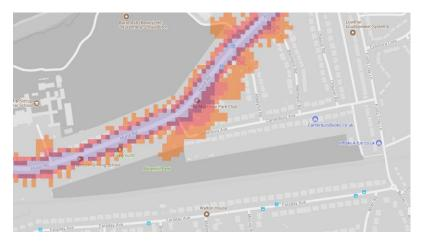
4. Lamborbey Park



5. Waring Park



6. Abbey Hill Park



7. Penhill Park



8. King George's Recreation Ground



9. Footcrays Meadows, Stable Meadow Sports Ground





10. Holly Oak Wood Park, Willersley Park, Marlborough Park

11. Parish Park



12. East Wickham Open Space



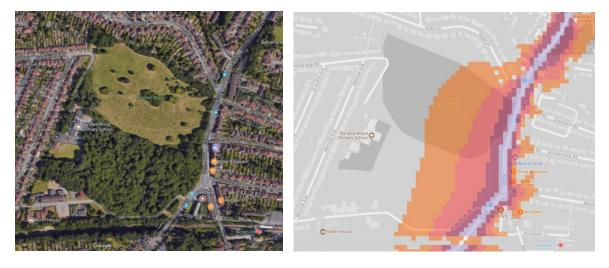
13. Russell Park



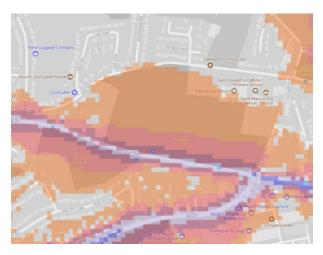
14. Danson Park



15. Bursted Wood



16. Shenstone Park, Big Hills Wood



17. Longlands Recreation Ground



18. Old Farm Park



19. Hurst Recreation Ground



20. St Mary's Recreation ground



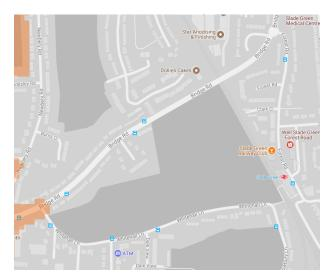
21. Hall Place and Gardens



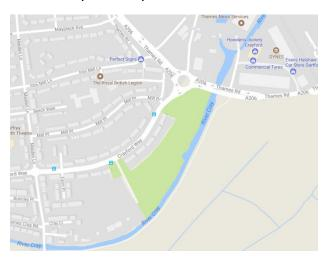
22. Martens Grove Park

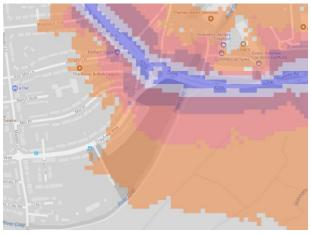


23. Slade Green Park



24. Crayford Way





25. Riverdale Road Park



26. Midhurst Hill Park



27. Abbey Wood (including Abbey Wood Rec & Clam Field Rec)

