Traffic noise maps of public parks in

Lambeth

May 2018

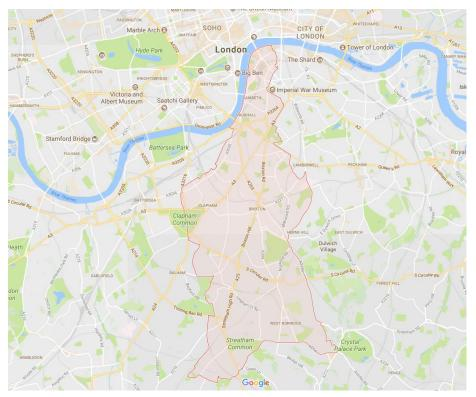
This document shows traffic noise maps for parks in the borough. The noise maps are taken from <u>http://www.extrium.co.uk/noiseviewer.html</u>. Occasionally, google earth or google map images are included to help the reader identify where the park is located.

Similar documents are available for all London Boroughs. These were created as part of research into the impact of traffic noise in London's parks. They should be read in conjunction with the main report and data analysis which are available at http://www.cprelondon.org.uk/resources/item/2390-noiseinparks.

The key to the traffic noise maps is shown here to the right. Orange denotes noise of 55 decibels (dB). Louder noises are denoted by reds and blues with dark blue showing the loudest. Where the maps appear with no colour and are just grey, this means there is no traffic noise of 55dB or above.

Average noise level (dB) 75.0 and over

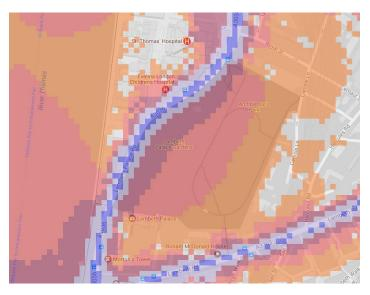




London Borough of Lambeth



1. Archbishop's Park, Lambeth Palace Gardens, St Mary's Gardens



2. Kennington Park



3. Vauxhall Pleasure Gardens



4. Vauxhall Park



5. Myatt's Fields



6. Larkhall Park



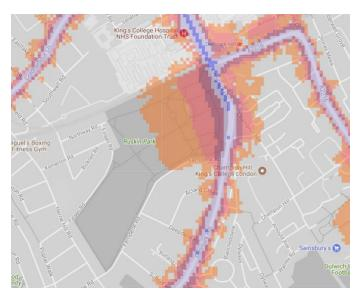
7. Max Roach Park



8. Clapham Common



9. Ruskin Park



10. Loughborough Park



11. Wyck Gardens



12. Brockwell Park



13. Rush Common



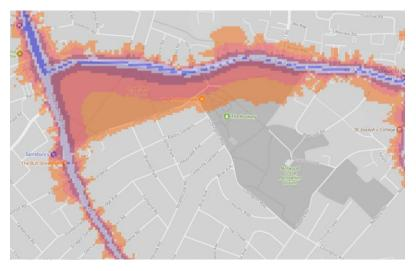
14. Agnes Riley Gardens



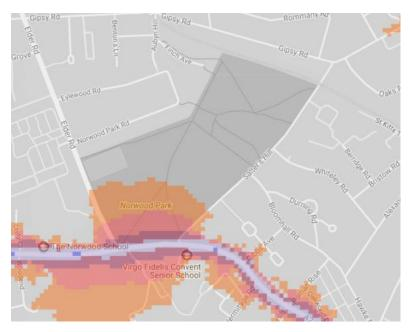
15. Hillside Gardens



16. Streatham Common, The Rookery, Norwood Grove Recreation Ground



17. Norwood Park



18. Streatham Vale Park



19. Jubilee Gardens



20. Bernie Spain Gardens



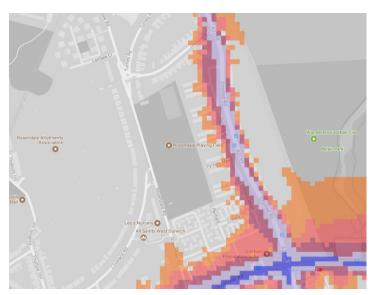
21. Lambeth Walk Open Space



22. Slade Gardens



23. Rosendale Playing Field



24. Peabody Hill

